

Barnstable Old Kings Highway Historic District Committee 200 Main Street, Hyannis, MA 02601, Tel 508.862.4787 Eml <u>erin.logan@town.barnstable.ma.us</u>

APPLICATION, CERTIFICATE OF APPROPRIATENESS

Application is hereby made, with five (5) complete sets, for the issuance of a Certificate of Appropriateness under Section 6 of Chapter 470, Acts and Resolves of Massachusetts, 1973, for proposed work as described below and on plans, drawings, or photographs accompanying this application for:

	Check all categorie	s that apply;	
1. <u>Building construction</u> :	New Addition	☐ Alteration	
2. <u>Type of Building</u> :	House Garage/barn	□ Shed □ Commen	rcial 🛛 Other
3. Exterior Painting, roof	new roof 🛛 color/materia	l change, of trim, siding,	window, door
4. <u>Sign</u> :	New Sign 🛛 Existing	Sign	xisting Sign
5. <u>Structure</u> : \Box Fence \Box	Wall Flagpole [\Box Retaining wall \Box	Tennis court 🛛 Other
6. <u>Pool</u> Swimming	Other man-made	e pool 🗹 Solar panels	□ Other
Type or Print Legibly: Date _05	5/03/2021		
NOTE: All applications must be signed by the	current owner		
Owner (print): Edward Hibben		_ Telephone #: _508-479-06	520
Address of Proposed Work: 9 Shept	nerds Way	Village Barnstable	Map Lot # 259 / 001/ 004
Mailing Address (if different)			
Owner's Signature Please see atta	ached property consent for	ːm*	
			n mounted all black matte solar
panels. (Solaria 370 with 41 En	phase IQ7+ inverters) Eac	h panel weighs 2.5lbs/sq	ft. Total system size 15.17kW.
Panels will sit 4" above roof.			
Agent or Contractor (print): Solar Ri	ising LLC	Telephone #: _50	8-744-6284
Address: 348 Main Street Mashpee		relephone #: <u></u> _{Email:} info@se	
Contractor/Agent' signature: <u>Nea</u>			
	//		APPROVED / DENIED
	-	·	
	Date	_ Members signatures	
	Conditions of approval		



Property Owner Consent Form

Owner: Edward Hibben

Address: 9 Shepherds Way

Town: Barnstable

State: MA

Zip: 02630

Phone: 508-479-0620

I hereby give permission to **Solar Rising Ilc.** and their representatives to pull the required permits for a solar installation on my property.

—Docusigned by: Edward Hibbun —IDD/CaesoF/D473

Property Owner

Neal Holmgren

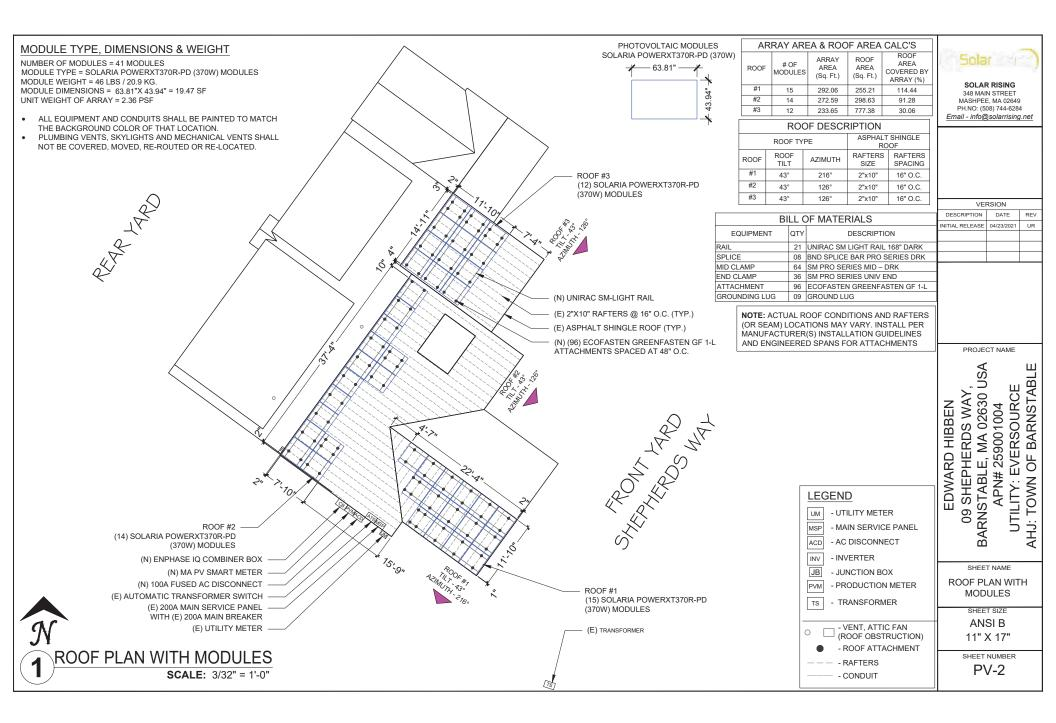
Solar Rising

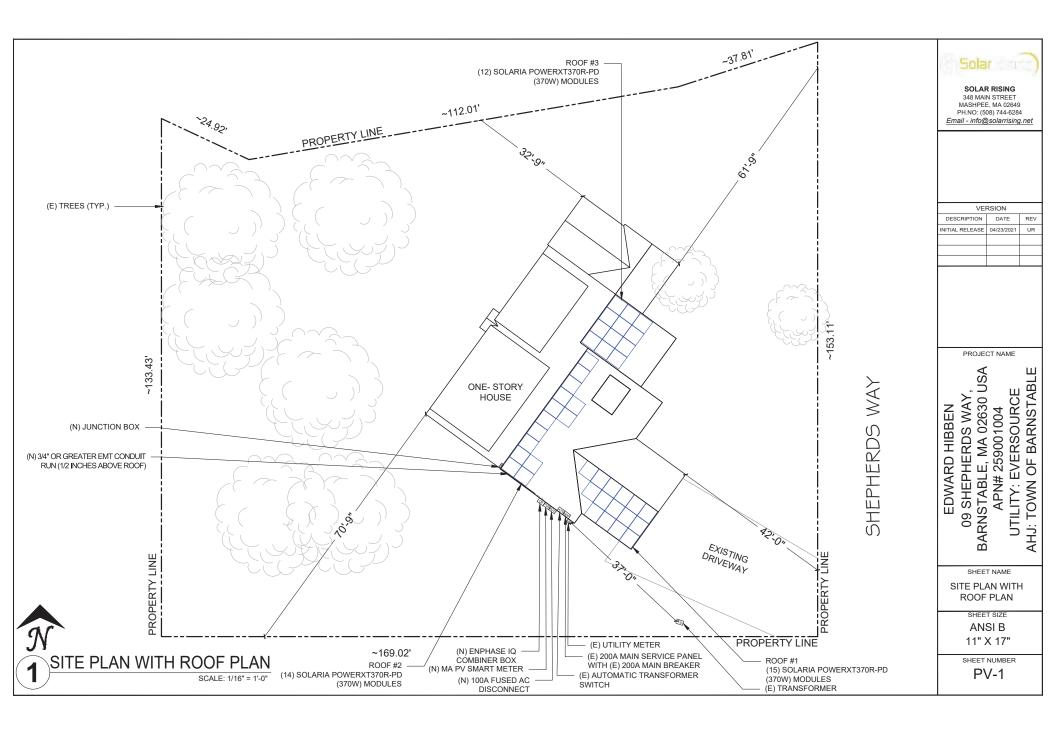
4/13/2021


Date

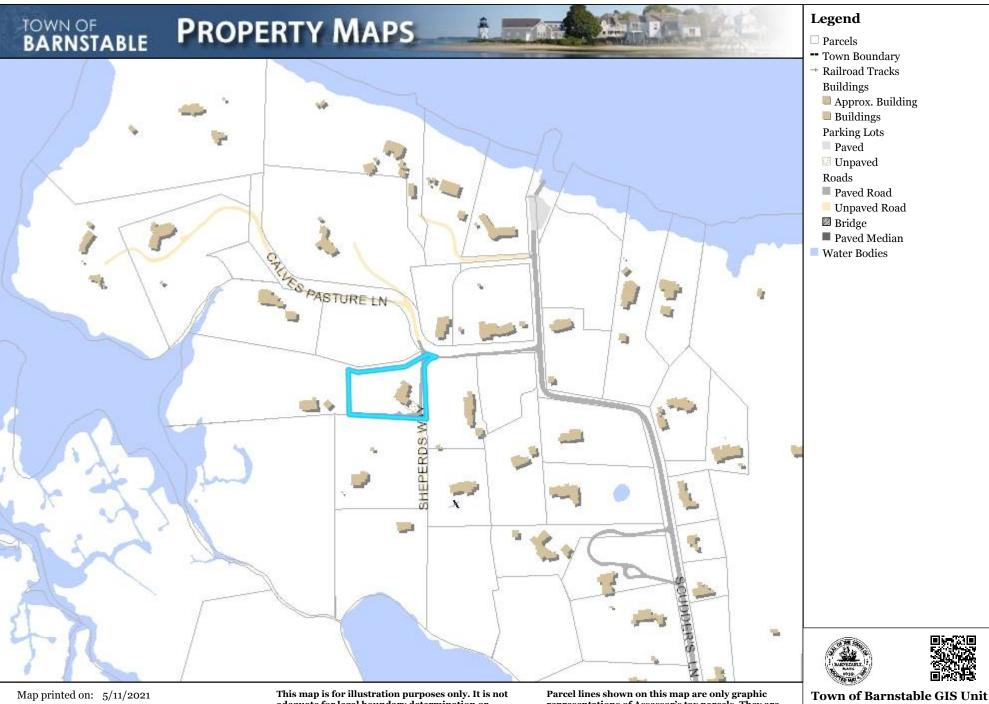
4/13/2021

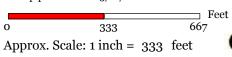
Date











adequate for legal boundary determination or regulatory interpretation. This map does not represent an on-the-ground survey. It may be generalized, may not reflect current conditions, and may contain cartographic errors or omissions.

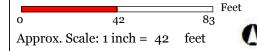
representations of Assessor's tax parcels. They are not true property boundaries and do not represent accurate relationships to physical objects on the map such as building locations.



gis@town.barnstable.ma.us



Map printed on: 5/11/2021



This map is for illustration purposes only. It is not adequate for legal boundary determination or regulatory interpretation. This map does not represent an on-the-ground survey. It may be generalized, may not reflect current conditions, and may contain cartographic errors or omissions.

Parcel lines shown on this map are only graphic representations of Assessor's tax parcels. They are not true property boundaries and do not represent accurate relationships to physical objects on the map such as building locations.





Town of Barnstable GIS Unit 367 Main Street, Hyannis, MA 02601 508-862-4624 gis@town.barnstable.ma.us

Historic Districts (OKH or HMSWHD) Abutter List for Subject Parcel 259001004

Direct abutters – all parcels that touch subject property including those across the street or way that would touch but for the road.

Parcel ID	Owner 1	Owner 2	Address Line 1	Address Line 2	City	State	z Zip
258078	BROWN, ROBERT CLINTON		6900 NW 87TH AVENUE		PARKLAND	FL	33067
259001001	IVES, J ATWOOD & ELIZABETH S		1010 WALTHAM ST #598		LEXINGTON	MA	02421
259001004	HIBBEN, EDWARD K & GRETCHEN I	Е	9 SHEPERDS WAY	PO BOX 1054	BARNSTABLE	MA	02630
259005	RAFA, MICHAEL J & HOFT, KRISTEN	٦	13 PARK STREET		RYE	NY	10580
259016	CARVER, DOROTHY E		PO BOX 309		YARMOUTH PORT	MA	02675

Page 1 of 1

Total Number of Abutters: 5

This list by itself does NOT constitute a "Certified List of Abutters" and is provided only as an aid to the determination of abutters. If a Certified Abutter List is required, you must contact the Assessing Division to have this list certified.



Barnstable Old Kings Highway Historic District Committee

200 Main Street, Hyannis, MA 02601, Tel 508.862.4787 Eml crin.logan@town.barnstable.ma.us

APPLICATION, CERTIFICATE OF APPROPRIATENESS

Application is hereby made, with five (5) complete sets, for the issuance of a Certificate of Appropriateness under Section 6 of Chapter 470, Acts and Resolves of Massachusetts, 1973, for proposed work as described below and on plans, drawings, or photographs accompanying this application for:

Check all categories that apply;
1. Building construction: 🗌 New 🔲 Addition 🕅 Alteration
2. Type of Building: 🛛 🕅 House 🗖 Garage/barn 🗍 Shed 🗍 Commercial 🗍 Other
3. Exterior Painting, roof 🔲 new roof 🕅 color/material change, of trim, siding, window, door
4. <u>Sign</u> : New Sign Existing Sign Repainting Existing Sign
5. <u>Structure</u> : Fence Wall Flagpole Retaining wall Tennis court Other
6. <u>Pool</u> Swimming Other man-made pool Solar panels Other
Type or Print Legibly: Date Aperl 29,202] NOTE: All applications must be signed by the current owner
Owner (print): Jessica Toffey Telephone #: 9788521608
Address of Proposed Work: \$15 Bay View Rol Village Barnsterble Map Lot 4
Address of Proposed Work: 215 Bay View Rol Village Barnsteible Map Lot # Mailing Address (if different) 215 Ash St. Winchendon MA Village 01475
Owner's Signature Ountering
Description of Proposed Work: Give particulars of work to be done: <u>Current door is compromised</u> .
Per home inspection Report: weather stripping is completely
gone and door doesn't close completely. Not energy
Agent or Contractor (print): Dan O'Neill Telephone #: 508 737-3719
Address: 351 Megan & Hyannis MA 02601 Email:
Address: 551 PHGAN 20 HQUNNY 1014 0 Contractor/Agent' signature: CSL - CSFA 105994 HIG 168722
For committee use only This Certificate is hereby APPROVED / DENIED
Date Members signatures
Conditions of approval

CERTIFICATE OF APPROPRIATENESS SPEC SHEET Please submit 5 copies

Foundation Type: (Max. 12" exposed) (material - I	prick/cement, other)			
Siding Type: Clapboard shingle other Material: red cedar white c				
Chimney Material:	Color	: <u> </u>		
Roof Material: (make & style)		Cole	or:	
Roof Pitch(s): (7/12 minimum)	(specify on p	lans for new build	lings, major additions)	
Window and door trim material: wood				
Size of cornerboards size of c	asings (1 X 4 min.)	color		
Rakes 1st member 2 nd member	_ Depth of overhang			
Window: (make/model) mater (Provide window schedule on plan for new building)	ial			
Window grills (please check all that apply_: true divided lights exterior glued grills CC American Str Door style and make: <u>Craits man left</u> ZP Garage Door, Style Size of	gie sylaterial (owner	site Col	or: <u>primed-stained</u> Color tradi	
Shutter Type/Style/Material:	1	Color:		COLOY
Shutter Type/Style/Material:		Color		
Gutter Type/Material:		Color		
Deck material: wood other material, spc	cify	Color		
Skylight, type/make/model/:	_material	Color:	Size:	
Sign size: Type/Mater	rials:	C	olor:	
Fence Type (max 6') Style	material:	Color:		
Retaining wall: Material:				
Lighting, freestanding	on building	illum	inating sign	
OTHER INFORMATION:				
THE ATTACHED CHECK LIST MUST BE	COMPLETED AND	SUBMITTED		

Please provide samples of paint colors, manufacturers brochure of windows, doors, garage door, fences, lamp posts etc

Signed: (plan preparer) (

m

Print Name Jessica losfei

OKH Cert Appropriateness 2020.doc

2

6

5. SIGNS

- □ Diagram of sign, showing graphics, size, design and height of post, color and materials. Site Plan on a GIS map or mortgage survey, OR photographs OR to-scale sketch of building elevation
- □ Spec sheet. showing location of proposed sign; and any tree to be removed near a freestanding sign.

6. SOLAR PANELS

- Drawing of location of panels on house showing roof and panel dimensions. □ Site plan showing location of building on property. (Assessors map may be submitted)
- \Box Height of solar panel above the roof.
- □ Color of panels
- \Box Finish (matt or glossy)
- 7. FEES

- Filing fee according to schedule, made payable to the <u>Town of Barnstable</u> E Legal ad fee \$19.84 check made payable to the <u>Town of Barnstable</u> for the required legal ad notification Note the filing fee and legal ad fees need to be on separate checks. We apologize in advance for any inconvenience
 - First Class Postage Stamps for abutter notification. Please contact the Barnstable Old King's Highway Office
- TV

Print ASSICK OTTOS
SIGNED (plan preparer) Open WINC
Date:EmailEMANDENY INCOMPLETE APPLICATIONS
Date: <u>U</u> <td< th=""></td<>
ATTENDANCE AT MEETINGS: If the applicant or his/her representative is not plan in the plan application may be either CONTINUED OR DENIED

011

	APPROVED T Division is filed
LEDDEAL PERIOD	the partial for approved plans from the unrealition issued by the
APPEAL I Encor	day waiting period to part and/or Certificate for Demonstron issued by
There is a ten (10) day appear period, prach	APPROVEDTENTED day waiting period for approved plans from the date the decision is med determined of Appropriateness and/or Certificate for Demolition issued by the Certificate of Appropriateness and/or Certificate for Demolition issued by the det by the Old King's Highway Historic District Committee may be picked up ed by the Old King's Highway Historic District Committee may be picked up dain Street, Hyannis, after expiration of the 14 day "wait" period. If the 14 th dain Street, Hyannis, after following business day.
There is a control This is necessary for each c	Certificate of Appropriate May Historic District Committee may be pleted up ed by the Old King's Highway Historic District Committee may be pleted up dain Street, Hyannis, after expiration of the 14 day "wait" period. If the 14 th dain Street, Hyannis, after expiration of the 14 day.
with Town Clerk. The Plans approv	ed by the Old Lings after expiration of the 14 day wait period.
Old King's Highway Committee. 200 N	Jain Street, Hyannis, and theying business day.
e Dovelonment Department, 2007	the afternoon of the following outside y

VED DI ANS

day falls on a Saturday, your plans will be available the afternoon of at Planning & Developme

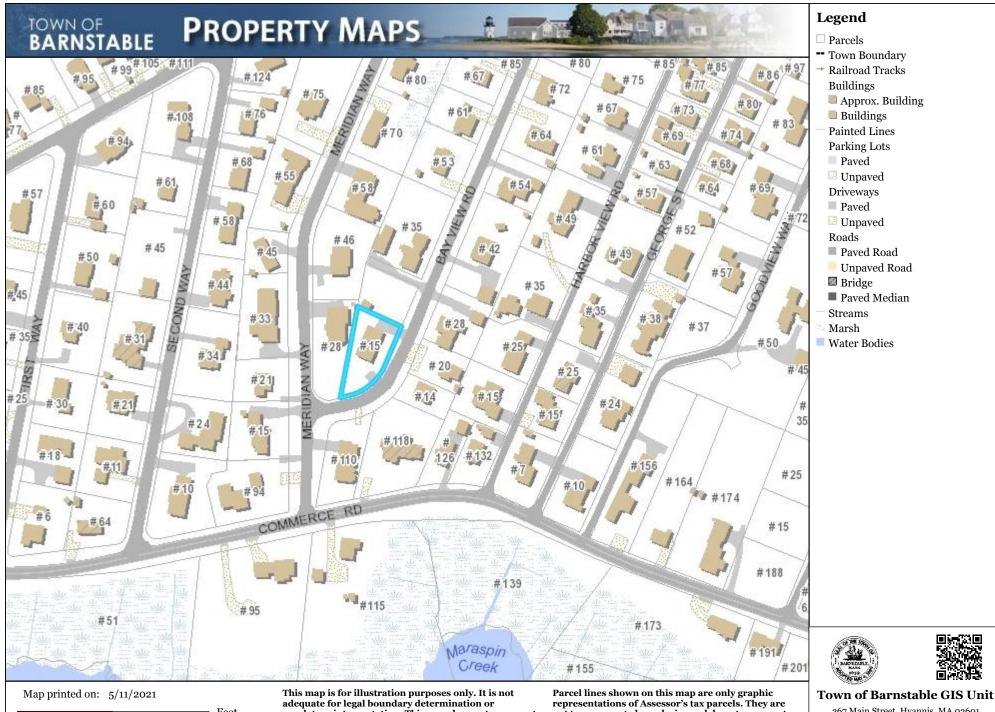
Applications that are denied may be appealed to the Old Kings Highway Regional Historic District Commission within 10 days of the filing of the decision with the Town Clerk. For more information, see the Bulletin of the Old Kings Highway

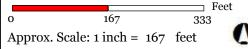
Regional Historic District Commission.

BUILDING PERMITS, OTHER AGENCY CONTACTS In most instances, before commencing work, a Building Permit is required. The Building Division will require a certified plot plan for new construction and/or demolition. Commercial work may require Site Plan approval. Demolitions: the applicant should check with the Building Division as to conformance with Zoning requirements.

All certificates issued will expire one year from the date of issue, or upon the expiration date of any building permit issued for the work, whichever expiration date shall be later. The committee may renew any certificate for one additional year providing the request for such renewal is received at least 30 days prior to the expiration date. QUESTIONS ABOUT YOUR APPLICATION? PLEASE CALL THE BARNSTABLE OLD KINGS HIGHWAY OFFICE AT 508 862-4787

5



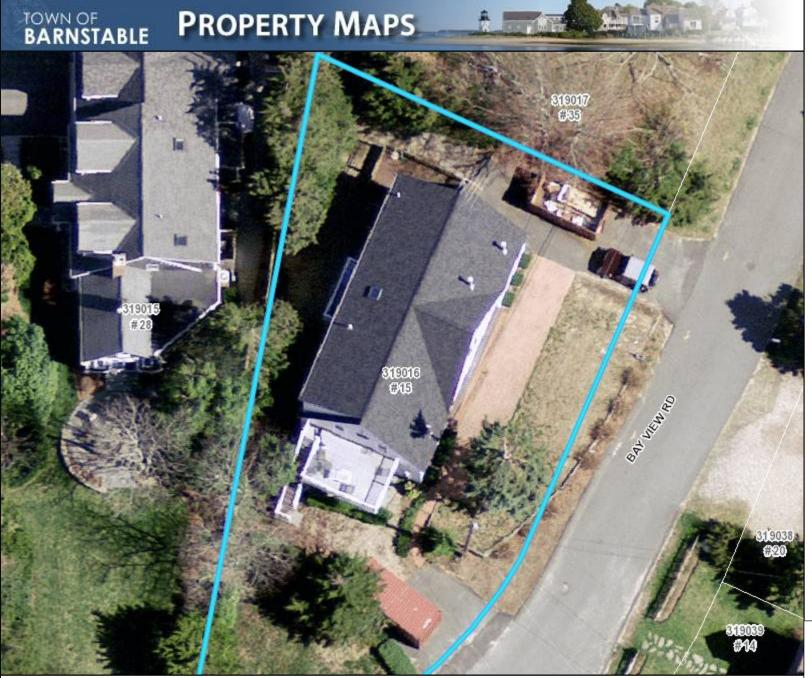


regulatory interpretation. This map does not represent an on-the-ground survey. It may be generalized, may not reflect current conditions, and may contain cartographic errors or omissions.

not true property boundaries and do not represent accurate relationships to physical objects on the map such as building locations.



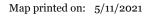
367 Main Street, Hyannis, MA 02601 508-862-4624 gis@town.barnstable.ma.us

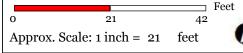


Legend

Road Names

Town of Barnstable GIS Unit 367 Main Street, Hyannis, MA 02601 508-862-4624 gis@town.barnstable.ma.us







This map is for illustration purposes only. It is not adequate for legal boundary determination or regulatory interpretation. This map does not represent an on-the-ground survey. It may be generalized, may not reflect current conditions, and may contain cartographic errors or omissions.

Parcel lines shown on this map are only graphic representations of Assessor's tax parcels. They are not true property boundaries and do not represent accurate relationships to physical objects on the map such as building locations.







Historic Districts (OKH or HMSWHD) Abutter List for Subject Parcel 319016

Direct abutters – all parcels that touch subject property including those across the street or way that would touch but for the road.

Parcel ID	Owner 1	Owner 2	Address Line 1	Address Line 2	City	State	Zip
319015	TELMAN, MARY CATHERINE & TIMOTHY TRS		PO BOX 153		BARNSTABLE	МА	02630
319016	AZORES, SHEILA & MARCIA	%TOFFEY, JOHN JAMES VI & JESSICA WELLS MOODY	215 ASH STREET		WINCHENDON	MA	01478
319017	ATKINS, SUSAN A TR	MELPIGNANO FAMILY IRREVOC TRST	26 PEEP TOAD ROAD		CENTERVILLE	МА	02632
319037	WILSON, GREGORY H & ANN R		137 STANLEY AVENUE		GLENSIDE	PA	19038
319038	BRANAGAN, DONALD & BLATT, KAREN B		56 MORSE ROAD		NEWTON	МА	02460
319039	TUFFY, GERALDINE & ROBERT E TRS	GERALDINE TUFFY TRUST	PO BOX 212		HANOVER	MA	02339
319040	SPURLING, DANIEL P & SUSAN M TRS	118 COMMERCE ROAD REALTY TRUST	2 REFLECTION DRIVE		SANDWICH	МА	02563
319041	PAYSON, RAYMOND A TR	RAYMOND A PAYSON REV LIVING TRUST	88 PALMER AVENUE		FALMOUTH	МА	02540

Page 1 of 1

Total Number of Abutters: 8

Report Generated On: 5/11/2021 9:38 AM

This list by itself does NOT constitute a "Certified List of Abutters" and is provided only as an aid to the determination of abutters. If a Certified Abutter List is required, you must contact the Assessing Division to have this list certified.



Barnstable Old Kings Highway Historic District Committee

200 Main Street, Hyannis, MA 02601, Tel 508.862.4787 Eml erin.logan@town.barnstable.ma.us

APPLICATION, CERTIFICATE OF APPROPRIATENESS

Application is hereby made, with five (5) complete sets, for the issuance of a Certificate of Appropriateness under Section 6 of Chapter 470, Acts and Resolves of Massachusetts, 1973, for proposed work as described below and on plans, drawings, or photographs accompanying this application for:

	Check all categories that apply;
1. Building construction:	New Addition Alteration (WINDOW + DOOVAT FRINK)
2. Type of Building:	House Garage/barn Shed Commercial Other
3. Exterior Painting, roof	new roof color/material change, of trim, siding, window, door
4. <u>Sign</u> :	□ New Sign □ Existing Sign □ Repainting Existing Sign
5. <u>Structure</u> : Fence	□ Wall □ Flagpole □ Retaining wall □ Tennis court □ Other
6. <u>Pool</u> Swimm	ning \Box Other man-made pool \Box Solar panels \Box Other
Type or Print Legibly: Date	04128/2021
NOTE: All applications must be signed l	by the current owner
Owner (print): KENNETH ON	DENISE DEHERTOGH Telephone #: 401-486-5065
	PERCIVAL PRIVE Village W. BARUSTALLE Map Lot # 111 / 0681
Mailing Address (if different)	
Owner's Signature See Art	ACHED AUTHOVIZATION
Description of Proposed Work:	Give particulars of work to be done: New WINDOW UNIT and FRONT ENTRY
DOOV AT FRONt of hou	USE (REJEVIC LOCATION AS PER FLAN) -
AT REAV of house N	Jew WOODEN DECK 1214 26', I New WINNOW off Kitchen
	ON EXISTING Screenel Porch on Lett WALL NOT VISAble
	Pizzi Home IM Provement INC Telephone #: 508 648-0265
Address: 1445 Now	The RD COTUIL, HA 02635 Email: PerHit & CAPizzi Hode. Com
Contractor/Agent' signature:	en KBrude
	For committee use only This Certificate is hereby APPROVED / DENIED
	Date Members signatures
	Conditions of approval

C	ERTIFICATE OF APP	ROPRIATENESS SI	PEC SHEET Ple	ase submit <mark>5 copies</mark>
Foundation Typ	pe: (Max. 12" exposed) (ma	aterial - brick/cement, ot	her)	
Siding Type:	Clapboard shingle Material: red cedar	_ other white cedar oth	er	Color:
Roof Material :	(make & style)		,	Color:
Roof Pitch(s):	(7/12 minimum)	(specify	y on plans for new b	wildings, major additions)
Window and de	oor trim material: wood_	other material, s	pecify AZE	K PUC WHite
Size of co	ornerboardss	ize of casings (1 X 4 mir	n.) color	
Rakes 1st meml	ber 2 nd member _	Depth of overh	ang	
Window: (mak	ce/model) ANDENSON 40	material CIAO	IE HUNGOLOT	WHITE
I TOVILLE WITHOV	v schedule on plun jor new	ounaings, major aaano	(13)	N NEW LUCATION THAN EXISTING Dictor able interior None Wing
Door style and r	HARE THERMATRU H STAY & PANA	material F	iberglass (Color: White
Garage Door, S	tyle	Size of opening	Material	Color
				· · · ·
Gutter Type/Ma	aterial:		Color:	
				•
Skylight, type/m	nake/model/:	material	Color:	Size:
Sign size:	Type/	Materials:		Color:
Fence Type (ma	x 6') Style	material:	Color:	
Retaining wall:	Material:			
Lighting, freesta	RMATION: OScr	on building <u>f</u> een Door R	REMovedyillun Eplaced on	To LEAD TO
				TO LEAD TO Deck
THE ATTACH	ED CHECK LIST MUST	BE COMPLETED AN	ID SUBMITTED	
T			11 Colored States and States - 10 Colored States	

Please provide samples of paint colors, manufacturers brochure of windows, doors, garage door, fences, lamp posts etc

Signed: (plan preparer) JUNUK BUND Print Name JEAN BOWDED CAPIZZI HOME I WPUNDEMENT INC 2 OKH Cert Appropriateness 2020.doc

5. SIGNS

- □ Diagram of sign, showing graphics, size, design and height of post, color and materials.
- \neg Spec sheet.
- □ Site Plan on a GIS map or mortgage survey, OR photographs OR to-scale sketch of building elevation showing location of proposed sign; and any tree to be removed near a freestanding sign.

6. SOLAR PANELS

- Drawing of location of panels on house showing roof and panel dimensions.
- □ Site plan showing location of building on property. (Assessors map may be submitted)
- ☐ Height of solar panel above the roof.
- \Box Color of panels
- ☐ Finish (matt or glossy)

7. FEES

- Filing fee according to schedule, made payable to the <u>Town of Barnstable</u>
- ⊥ Legal ad fee \$19.84 check made payable to the <u>Town of Barnstable</u> for the required legal ad notification Note the filing fee and legal ad fees need to be on separate checks. We apologize in advance for any inconvenience this may cause.
- □ First Class Postage Stamps for abutter notification. Please contact the Barnstable Old King's Highway Office

SIGNED (plan preparer) 41	en Bruch	Print JEAN KBOWNEN
		(A Dizzi HANG THONAULE MART INL
NOTE: The Old Kings Highway H	Email	SOF 642 0265 PERMIT C CAPIZZI HOME . LOM MAY DENY INCOMPLETE APPLICATIONS

ATTENDANCE AT MEETINGS: If the applicant or his/her representative is not present during the hearing is scheduled, the application may be either CONTINUED OR DENIED

APPEAL PERIOD

APPROVED PLANS

PLAN PICK UP

There is a ten (10) day appeal period, plus a 4 day waiting period for approved plans from the date the decision is filed with Town Clerk. This is necessary for each Certificate of Appropriateness and/or Certificate for Demolition issued by the Old King's Highway Committee. Plans approved by the Old King's Highway Historic District Committee may be picked up at Planning & Development Department, 200 Main Street, Hyannis, after expiration of the 14 day "wait" period. If the 14th day falls on a Saturday, your plans will be available the afternoon of the following business day.

DENIALS

Applications that are denied may be appealed to the Old Kings Highway Regional Historic District Commission within 10 days of the filing of the decision with the Town Clerk. For more information, see the Bulletin of the Old Kings Highway Regional Historic District Commission.

BUILDING PERMITS, OTHER AGENCY CONTACTS

In most instances, before commencing work, a Building Permit is required. The Building Division will require a certified plot plan for new construction and/or demolition. Commercial work may require Site Plan approval. Demolitions: the applicant should check with the Building Division as to conformance with Zoning requirements.

All certificates issued will expire one year from the date of issue, or upon the expiration date of any building permit issued for the work, whichever expiration date shall be later. The committee may renew any certificate for one additional year, providing the request for such renewal is received at least 30 days prior to the expiration date.

QUESTIONS ABOUT YOUR APPLICATION? PLEASE CALL THE BARNSTABLE OLD KINGS HIGHWAY OFFICE AT 508 862-4787

Capizzi Home Improvement Inc. Specifications and Estimates

STATE OF MASSACHUSETTS

LETTER OF AUTHORIZATION TO APPLY FOR A BUILDING PERMIT

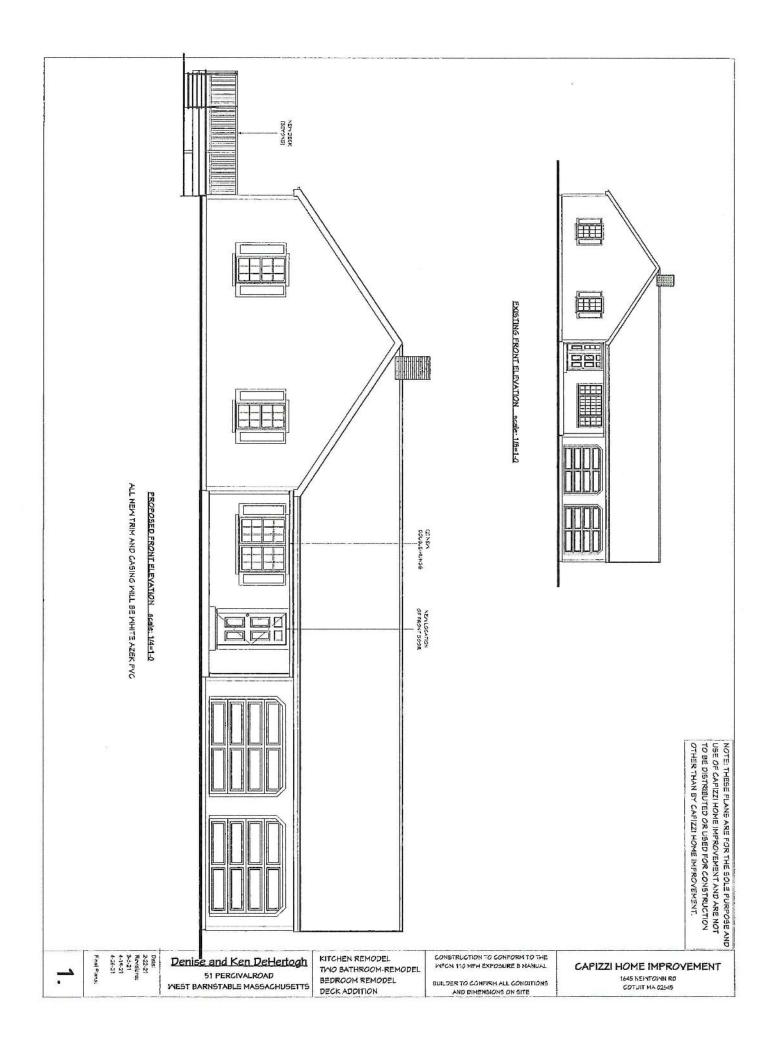
WE, DENISE & KEN DEHERTOGH, OWN THE PROPERTY LOCATED AT 51 PERCIVAL DRIVE IN

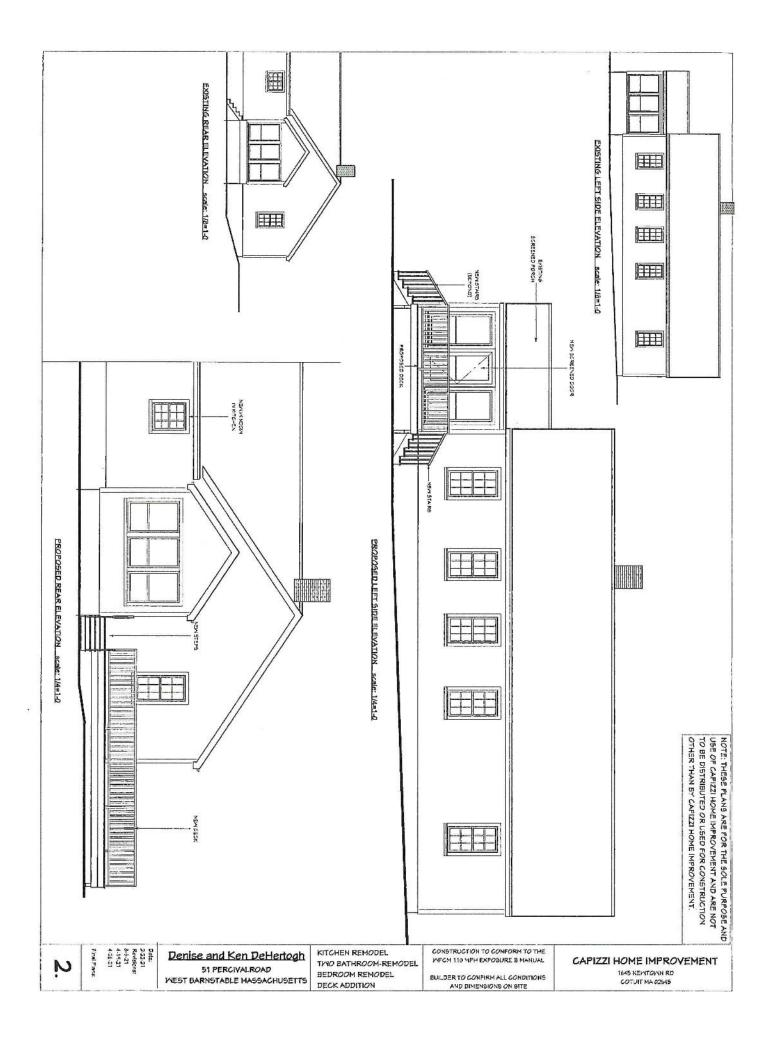
WEST BARNSTABLE, MASSACHUSETTS.

I HAVE AUTHORIZED <u>CAPIZZI HOME IMPROVEMENT</u> TO ACT AS MY AGENT TO APPLY FOR A BUILDING PERMIT IN ACCORDANCE WITH 780 CMR, THE MASSACHUSETTS STATE BUILDING CODE. BARNITATIC OWN KINGI H.W SWORLD AI

SIGNATURE OF OWNER:	A CH Square addited
OWNER'S ADDRESS:	51 PERCIVAL DRIVE, WEST BARNSTABLE MA 02668
OWNER'S TELEPHONE:	(401) 330-9409
LESSEE'S SIGNATURE:	
LESSEE'S ADDRESS:	
LESSEE'S TELEPHONE:	
APLLICANT'S SIGNATURE:	
APPLICANT'S ADDRESS:	1645 Newtown Rd., Cotuit, MA 02635
APPLICANT'S TELEPHONE:	508-428-9518
RESPONSIBLE OFFICER:	
RESPONSIBLE OFFICER ADDRE	SS:
RESPONSIBLE OFFICER TELEPH	HONE:

Page 7 of 7





51 PERCIVAL DRIVE WEST BARNSTABLE REMODEL WITH NEW DECK



51 PERCIVAL DRIVE WEST BARNSTABLE REMODEL WITH NEW DECK




REAV (New Deck Will go To Right of Existing Screened Room

NO CHANGE Deck ON OPPO. Side NO

51 PERCIVAL DRIVE WEST BARNSTABLE REMODEL WITH NEW DECK



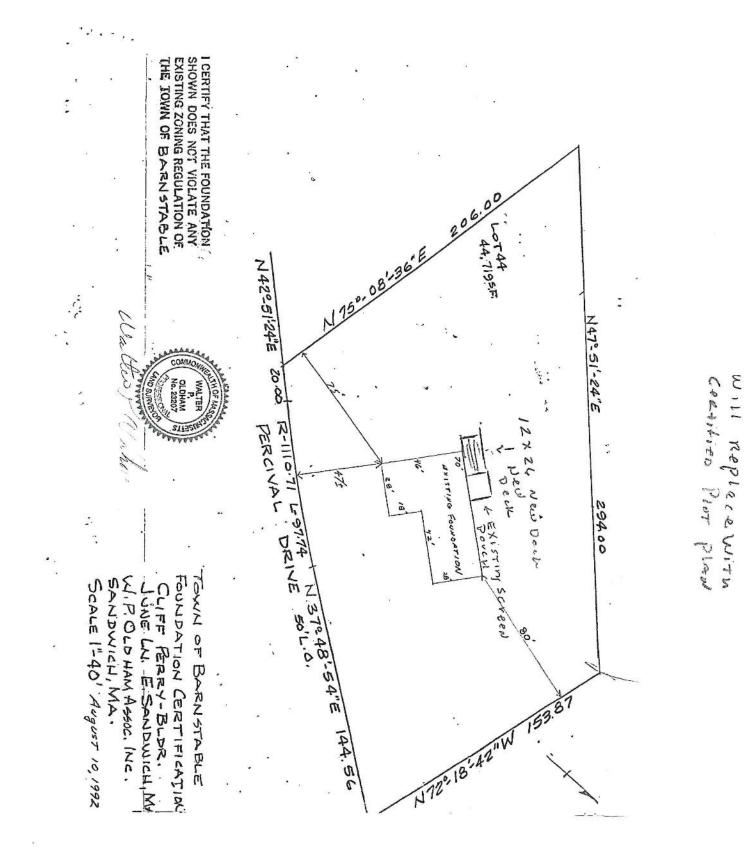
Existing REAR Porch New Deck NEXT To This. Views from the Road 51 Percival Drive, West Barnstable

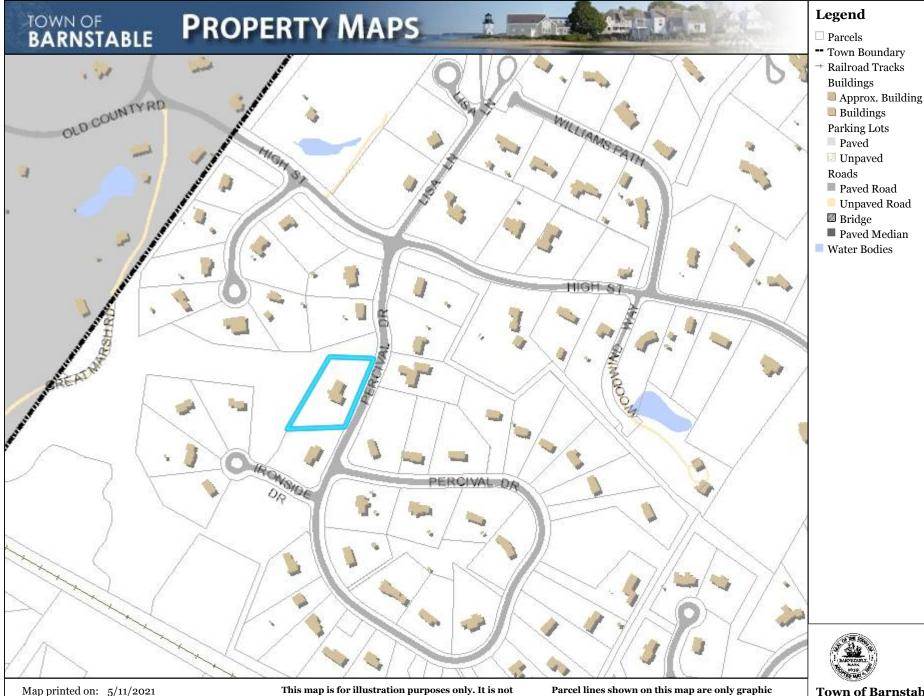


Lett Frink



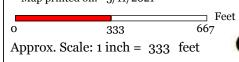
Right Front







367 Main Street, Hyannis, MA 02601 508-862-4624 gis@town.barnstable.ma.us

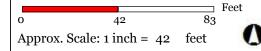


This map is for illustration purposes only. It is not adequate for legal boundary determination or regulatory interpretation. This map does not represent an on-the-ground survey. It may be generalized, may not reflect current conditions, and may contain cartographic errors or omissions.

Parcel lines shown on this map are only graphic representations of Assessor's tax parcels. They are not true property boundaries and do not represent accurate relationships to physical objects on the map such as building locations.



Map printed on: 5/11/2021



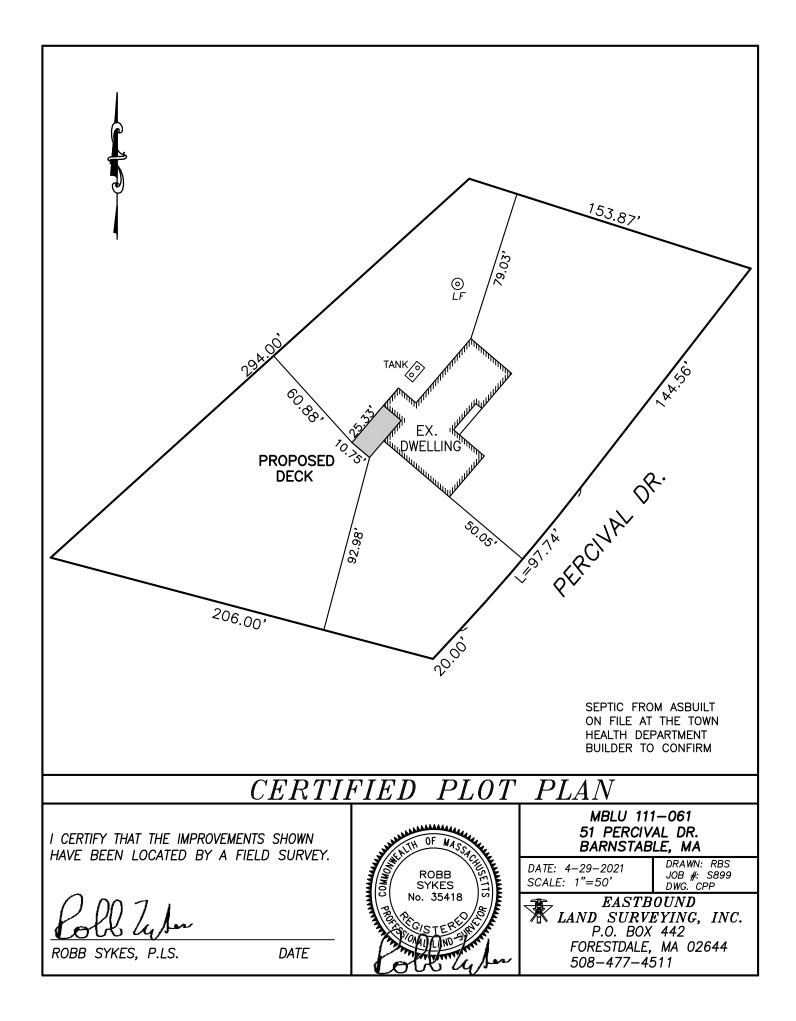
This map is for illustration purposes only. It is not adequate for legal boundary determination or regulatory interpretation. This map does not represent an on-the-ground survey. It may be generalized, may not reflect current conditions, and may contain cartographic errors or omissions.

Parcel lines shown on this map are only graphic representations of Assessor's tax parcels. They are not true property boundaries and do not represent accurate relationships to physical objects on the map such as building locations.





Town of Barnstable GIS Unit 367 Main Street, Hyannis, MA 02601 508-862-4624 gis@town.barnstable.ma.us



Historic Districts (OKH or HMSWHD) Abutter List for Subject Parcel 111068

Direct abutters – all parcels that touch subject property including those across the street or way that would touch but for the road.

Parcel ID	Owner 1	Owner 2	Address Line 1	Address Line 2	City	State	Zip
110001021	RESIDENT		12 IRONSIDE DR		WEST BARNSTABLE	MA	02668
111059	STAHLEY, DOROTHY E		44 PERCIVAL DRIVE		WEST BARNSTABLE	MA	02668
111060	JAMES, ZAMAR O & MUIRHEAD, SHANTOL K		60 PERCIVAL DRIVE		WEST BARNSTABLE	MA	02668
111068	DEHERTOGH, KENNETH W JR & DENISE A		51 PERCIVAL DRIVE		WEST BARNSTABLE	MA	02668
111069	WEEKES CROSSING COMM ASSOC		P O BOX 834		WEST BARNSTABLE	MA	02668

Page 1 of 1

Total Number of Abutters: 5

This list by itself does NOT constitute a "Certified List of Abutters" and is provided only as an aid to the determination of abutters. If a Certified Abutter List is required, you must contact the Assessing Division to have this list certified.



Barnstable Old Kings Highway Historic District Committee 200 Main Street, Hyannis, MA 02601, Tel 508.862.4787 Eml <u>erin.logan@town.barnstable.ma.us</u>

APPLICATION, CERTIFICATE OF APPROPRIATENESS

Application is hereby made, with five (5) complete sets, for the issuance of a Certificate of Appropriateness under Section 6 of Chapter 470, Acts and Resolves of Massachusetts, 1973, for proposed work as described below and on plans, drawings, or photographs accompanying this application for:

	Check all cate	egories that apply;	
1. Building construction:	☑ New □ Addition	n 🗌 Alteration	
2. <u>Type of Building</u> :	House Garage/	barn 🗆 Shed 🗆 Comm	ercial D Other
3. Exterior Painting, roof	\Box new roof \Box color/matrix	aterial change, of trim, siding	g, window, door
4. <u>Sign</u> :	□ New Sign □ Exi	sting Sign 🛛 Repainting	Existing Sign
5. <u>Structure</u> : Fence	□ Wall □ Flagpol	e 🛛 Retaining wall 🗌	Tennis court 🛛 Other
6. <u>Pool</u> Swimm	ning 🗌 Other man-	made pool 🔲 Solar panels	Other
. Type or Print Legibly: Date NOTE: All applications must be signed be	4/26/21 by the current owner		
Owner (print): Elisabeth Ga	rrett Widmer	Telephone #: 603 387-7	7018
			ableMap Lot #132, parcel 015
Mailing Address (if different)	D Box 308, Cornish Flat, N	NH 03746	Mup Dot "
Owner's Signature Elisabet			
Description of Proposed Work: Install 72 feet of 6' cedar sto	-		
Note: this fence is like the	e one abuttor, Margaret	Rankin, was approved for	in your meeting of 2/12/20
Agent or Contractor (print): Bar	nstable Fence Company	Telephone #: _5	08 428-4200
Address: 445 Osterville West	Barnstable Road	_{Email:} Barnst	ableFenceCo@gmail.com
Contractor/Agent' signature:	Paul Candito		
	For committee use only	This Certificate is hereby	APPROVED / DENIED
	Date	Members signatures	
	Conditions of approval _		

CERTIFICATE OF APPROPRIATENESS SPEC SHEET Please submit 5 copies

	1 / (ent, other)			
Siding Type: Clapboard Material:	red cedar white cedar	other	Color:		
Chimney Material: Color:					
Roof Material: (make &	style)		_ Color:		
Roof Pitch(s): (7/12 min	imum) (specify on plans for ne	w buildings, major additions)		
Window and door trim n	naterial: wood other mat	terial, specify			
Size of cornerboards	s size of casings (1 X	(4 min.) color	ſ		
Rakes 1st member	2 nd member Depth of	foverhang			
Window: (make/model) (Provide window schedule	material on plan for new buildings, major o	color			
Window grills (please che true divided lights _	eck all that apply_: exterior glued grills grills	between glass rem	ovable interior None		
Door style and make:	materi	al	Color:		
Garage Door, Style	Size of opening	Material	Color		
	Size of opening				
Shutter Type/Style/Mater		Color:			
Shutter Type/Style/Material:	ial:	Color: Color:			
Shutter Type/Style/Material: Gutter Type/Material: Deck material: wood	ial: other material, specify	Color: Color: Col			
Shutter Type/Style/Material: Gutter Type/Material: Deck material: wood Skylight, type/make/mode	ial: other material, specify	Color: Color: Color:	or: Size:		
Shutter Type/Style/Material: Gutter Type/Material: Deck material: wood Skylight, type/make/mode Sign size:	al:	Color: Color: Color:	or: Size:		
Shutter Type/Style/Material: Gutter Type/Material: Deck material: wood Skylight, type/make/mode Sign size: Fence Type (max 6') Styl Retaining wall: Material:	al:	Color: Color: Color: Color:	or: Size: Color: Natural		
Shutter Type/Style/Material: Gutter Type/Material: Deck material: wood Skylight, type/make/mode Sign size: Fence Type (max 6 [°]) Styl Retaining wall: Material: Lighting, freestanding	al:	Color: Color:Color: Color: CedarColor: il	or:Size: Color: Natural luminating sign		

THE ATTACHED CHECK LIST MUST BE COMPLETED AND SUBMITTED

Please provide samples of paint colors, manufacturers brochure of windows, doors, garage door, fences, lamp posts etc

Signed: (plan preparer) _____ Print Name _____

5. SIGNS

- Diagram of sign, showing graphics, size, design and height of post, color and materials.
- \Box Spec sheet.
- □ Site Plan on a GIS map or mortgage survey, OR photographs OR to-scale sketch of building elevation showing location of proposed sign; and any tree to be removed near a freestanding sign.

6. SOLAR PANELS

- □ Drawing of location of panels on house showing roof and panel dimensions.
- □ Site plan showing location of building on property. (Assessors map may be submitted)
- \Box Height of solar panel above the roof.
- \Box Color of panels
- \Box Finish (matt or glossy)

7. FEES

- **Filing fee** according to schedule, made payable to the <u>Town of Barnstable</u>
- Legal ad fee \$19.84 check made payable to the <u>Town of Barnstable</u> for the required legal ad notification Note the filing fee and legal ad fees need to be on separate checks. We apologize in advance for any inconvenience this may cause.
- First Class Postage Stamps for abutter notification. Please contact the Barnstable Old King's Highway Office

SIGNED (plan preparer) Elisabeth G	arrett Widmer	Print _Elisabeth Garrett Widmer
Date: 4/26/21	Tel. Phone no's: <u>603 387-7018</u>	
	Email <u>betsywidmer@comcast.ne</u>	t
NOTE: The Old Kings Highway Histo	ric District Committee MAY DENY IN	COMPLETE APPLICATIONS

ATTENDANCE AT MEETINGS: If the applicant or his/her representative is not present during the hearing is scheduled, the application may be either CONTINUED OR DENIED

APPEAL PERIOD

APPROVED PLANS

PLAN PICK UP

There is a ten (10) day appeal period, plus a 4 day waiting period for approved plans from the date the decision is filed with Town Clerk. This is necessary for each Certificate of Appropriateness and/or Certificate for Demolition issued by the Old King's Highway Committee. Plans approved by the Old King's Highway Historic District Committee may be picked up at Planning & Development Department, 200 Main Street, Hyannis, after expiration of the 14 day "wait" period. If the 14th day falls on a Saturday, your plans will be available the afternoon of the following business day.

DENIALS

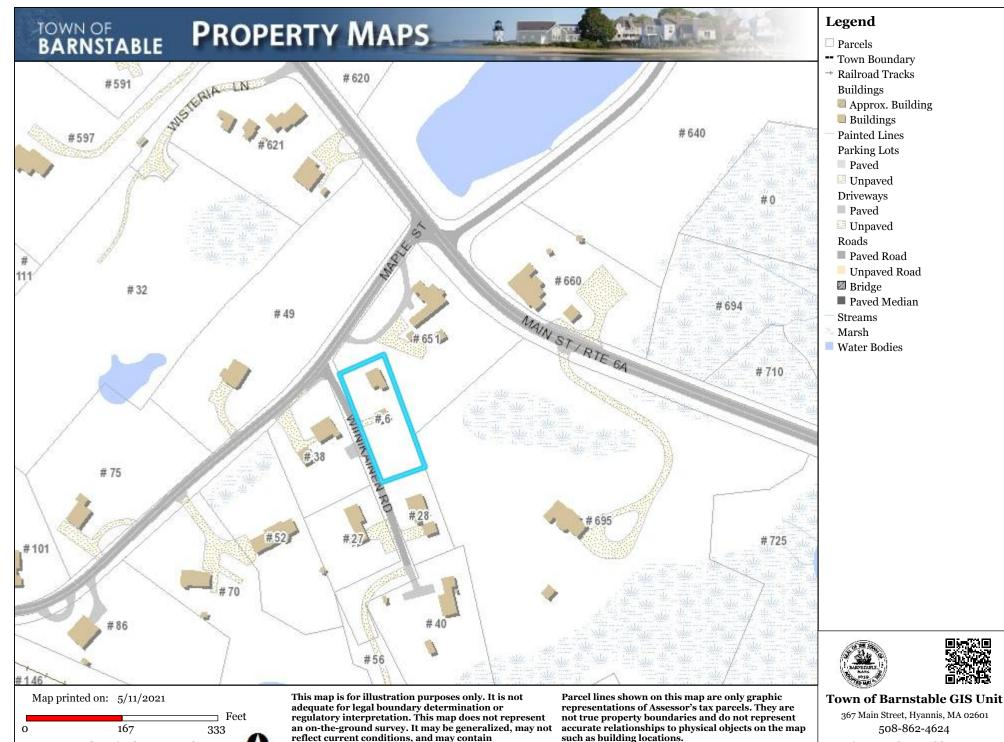
Applications that are denied may be appealed to the Old Kings Highway Regional Historic District Commission within 10 days of the filing of the decision with the Town Clerk. For more information, see the Bulletin of the Old Kings Highway Regional Historic District Commission.

BUILDING PERMITS, OTHER AGENCY CONTACTS

In most instances, before commencing work, a Building Permit is required. The Building Division will require a certified plot plan for new construction and/or demolition. Commercial work may require Site Plan approval. Demolitions: the applicant should check with the Building Division as to conformance with Zoning requirements.

All certificates issued will expire one year from the date of issue, or upon the expiration date of any building permit issued for the work, whichever expiration date shall be later. The committee may renew any certificate for one additional year, providing the request for such renewal is received at least 30 days prior to the expiration date.

QUESTIONS ABOUT YOUR APPLICATION? PLEASE CALL THE BARNSTABLE OLD KINGS HIGHWAY OFFICE AT 508 862-4787



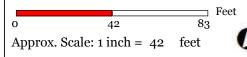
cartographic errors or omissions.

Approx. Scale: 1 inch = 167 feet

gis@town.barnstable.ma.us



Map printed on: 5/11/2021



This map is for illustration purposes only. It is not adequate for legal boundary determination or regulatory interpretation. This map does not represent an on-the-ground survey. It may be generalized, may not reflect current conditions, and may contain cartographic errors or omissions.

Parcel lines shown on this map are only graphic representations of Assessor's tax parcels. They are not true property boundaries and do not represent accurate relationships to physical objects on the map such as building locations.

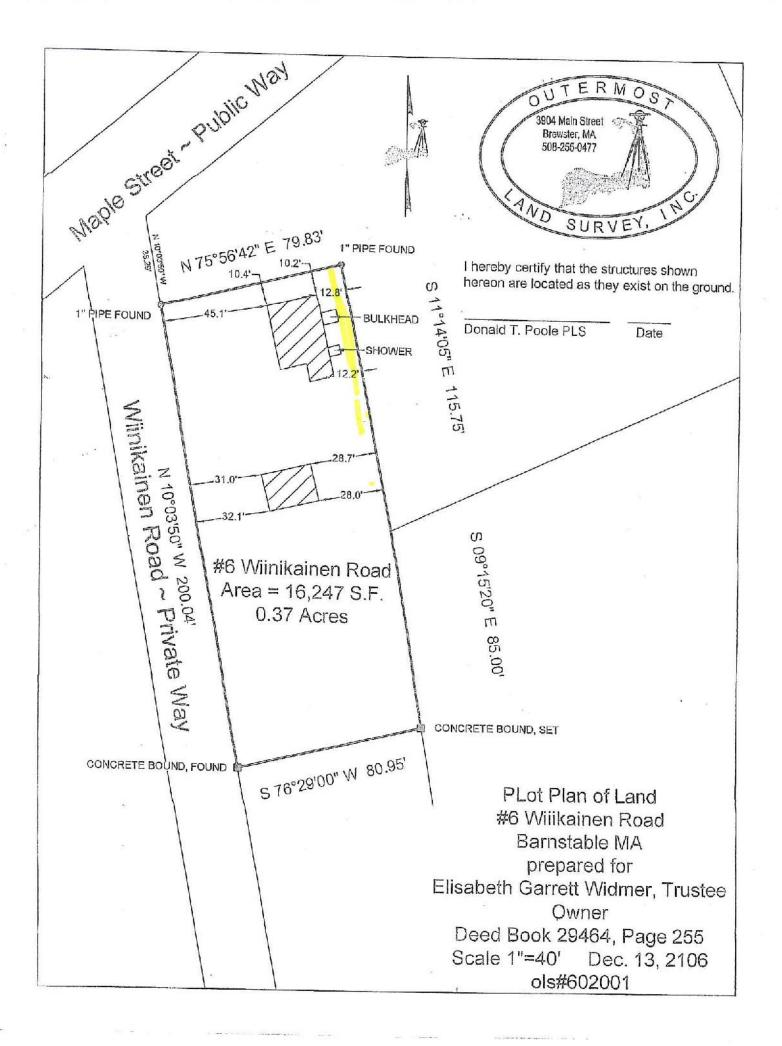




Town of Barnstable GIS Unit 367 Main Street, Hyannis, MA 02601 508-862-4624 gis@town.barnstable.ma.us

Legend

Road Names







Historic Districts (OKH or HMSWHD) Abutter List for Subject Parcel 132015

Direct abutters – all parcels that touch subject property including those across the street or way that would touch but for the road.

Parcel ID	Owner 1	Owner 2	Address Line 1	Address Line 2	City	State	Zip
132015	WIDMER, ELISABETH GARRETT TR	ELISABETH GARRETT WIDMER REV TR	PO BOX 308		CORNISH FLAT	NH	03846-0308
132016	HALLAM, ROBERT D & SUZANNE N		40 JOSIAH'S PATH		WEST BARNSTABLE	MA	02668
132018	CHASE, WILLIAM M & MARGARET R		P O BOX 502		WEST BARNSTABLE	MA	02668
132020	AHONEN, JEAN A		PO BOX 150		WEST BARNSTABLE	MA	02668
156005	LEARY, JOSEPH F & SUSANNE H		PO BOX 488		WEST BARNSTABLE	MA	02668-0488
156057	MARGARETS AT BURSLEY MANOR LLC		651 MAIN ST./RTE 6A(W.BARN.)		WEST BARNSTABLE	MA	02668

Page 1 of 1

Total Number of Abutters: 6

This list by itself does NOT constitute a "Certified List of Abutters" and is provided only as an aid to the determination of abutters. If a Certified Abutter List is required, you must contact the Assessing Division to have this list certified.